

MINUTES

COMMUNITY CENTER FEASIBILITY TASK FORCE

3600 Tremont Road | Upper Arlington, OH 43221 614-583-5030 | upperarlingtonoh.gov

FACILITIES & PARTNERSHIPS SUBCOMMITEE

October 5, 2020

Due to the ongoing situation with COVID-19 and pursuant to H.B. 197, this Community Center Feasibility Task Force, Facilities & Partnerships Sub-Committee Meeting was convened remotely via video-conference using Zoom.

This meeting was called to order by Chair Comfort at 3:00 p.m.

SUBCOMMITTEE

MEMBERS PRESENT: Subcommittee Chairperson Greg Comfort, Yanitza Brongers-

Marrero, Wendy Gomez, Chuck Manofsky and Bill Westbrook

SUBCOMMITTEE

MEMBERS ABSENT: None

TASK FORCE MEMBERS

PRESENT: Chairperson Margie Pizzuti, Chairperson Nick Lashukta,

Linda Mauger, Linda Moulakis

STAFF PRESENT: City Manager Steve Schoeny, Assistant City Manager Dan

Ralley, Community Affairs Director Emma Speight, Parks & Recreation Director Debbie McLaughlin, Parks Planning & Development Manager Jeff Anderson, Economic Development Director Joseph Henderson, City Attorney

Darren Shulman

CONSULTANTS

PRESENT: Nan Weir, Williams Architects; Aaron Domini/Rick Fay, OHM

GUESTS

PRESENT: Frank Kass, Continental Real Estate

1. Welcome / Opening Remarks

Chair Comfort welcomed attendees and explained the ZOOM/in person hybrid format. He then shared how the subcommittee had reached a ranking for the top two sites for further investigation. Kingsdale was ranked as the number one site

and MSC as number two. He explained that the goal would be for the subcommittee to make a recommendation on a single site to the full Task Force.

1a. Motion to Approve the September 14, 2020 Facilities & Partnership Sub-Committee Minutes

Mr. Westbrook moved, seconded by Ms. Gomez, to approve the minutes of the September 14, 2020 Facilities & Partnership Subcommittee Meeting.

VOTING AYE: Comfort, Brongers-Marrero, Gomez, Manofsky, Westbrook

VOTING NAY: None

ABSENT: None

Motion carried.

2. Presentation of Preliminary Site Concepts and Building Staking

Nan Weir began the presentation with a reminder of the Core Activities that were recommended in Phase I and then Rick Fay gave an overview of the site evaluation and selection process, including a parking analysis. Following this Nan shared preliminary blocking and stacking diagrams, but explained that they were still very early in the process. The first site shared was the MSC site and included a conceptual site plan. This concept included administrative and police functions in the same building as the community center.

Frank Kass then shared the concept for the overall Kingsdale development, giving an overview of the parking and three different buildings planned for the site. This included and alternative site plan that allocated space for the community center. After this Nan shared a blocking and staking diagram for how a community center could fit within the allotted space.

At the end of her presentation Nan shared a calendar with upcoming meetings including focus groups and a community meeting. She indicated that development of potential costs would be part of the next step along with additional development of the concepts.

3. Discussion of Concepts and Next Steps

Following the presentation, subcommittee members asked a series of questions.

Bill Westbrook asked for further explanation of how the community center building on the Kingsdale site was located in relation to the office uses. Nan clarified that the offices would be located in the same building as the community center, but on the upper floors.

Yanitza Brongers-Marrero asked for additional detail on how the community center uses on the Kingsdale site would relate to the other buildings being proposed. Nan responded that as they continue to develop the concepts in more detail, they will be able to adjust each building concepts to the specifics of each site.

Greg Comfort asked about potential traffic impacts and the need for additional traffic study on both sites. Nan indicated that traffic flow would be something they continue to study as they develop the plans. Greg also clarified that Williams had looked at options at the MSC site that preserved the existing building, but that these required a separate parking garage and that it was very difficult to work around the existing building.

Wendy Gomez asked for additional detail on how the other buildings in the Kingsdale development might change depending on whether or not the community center was built. Frank provided additional information on the amenities that would be included in the senior housing and the populations that they would serve. He clarified that there was the same amount of office in both options.

Chuck Manofsky asked about the schedule for the Continental development and Frank provided detail on their schedule for closing on the property.

City Manager Steve Schoeny asked what Continental planned to do with the blue bricks. Frank shared that they did not want them, but that they may try to make them available to the community.

Greg asked for additional detail on the office located on the Kingsdale site and City Manager Schoeny explained that the City felt the office use would be very desirable given the proximity to various amenities.

Greg shared that he felt there was potential for more synergy at the Kingsdale location. Yanitza agreed with Greg and also brought up that the design should provide an enhanced pedestrian connection on the south side of the site for people accessing the community center from Northwest Blvd. Bill brought up that the potential for expansion should be considered on each site.

Greg indicated that next Monday would not be enough time to revise the concepts and recommended that the revised concepts and costs be reviewed at the October 26th meeting.

4. Public Comment

Task Force Chairperson Margie Pizzuti thanked the subcommittee, consultants, and City staff. Task Force member Linda Moulakis asked if the subcommittee would recommend one site to City Council. There was consensus among the subcommittee that recommending one site would be the preferred approach.

* * *


The meeting was adjourned at 4:45 p.m.

	Chairperson
ATTEST:	Secretary
Secretary	



Community Center Feasibility Study

Facilities Sub-Committee Meeting 5 October 2020











OVERVIEW OF PRESENTATION

Opening Remarks

Core Activities

Site Evaluation and Selection

Preliminary Concept Development

Municipal Services Center Site – Municipal Services & Community Center

Kingsdale Site - Mixed Use Development

Kingsdale Site - Community Center

Next Steps - Upcoming Meetings

Oct. 7 - Stakeholder Focus Group Meetings

Oct. 8 – Stakeholder Focus Groups Meetings

Oct. 8 – Community Meeting












Community Center Feasibility Study

CORE ACTIVITIES

















EXERCISE GROUP FITNESS





CULTURAL

Upper Arlington Community Center Feasibility Study




Upper Arlington Community Center Feasibility Study



Community Center Feasibility Study

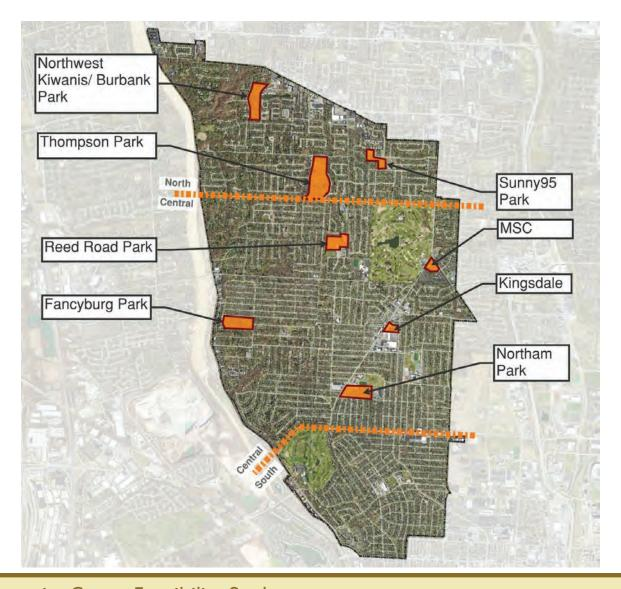
SITE EVALUATION & SELECTION











	4						USELWINAII SITE EVA	AMAINT			-				() mail	
	5711 = 4.4	NIC TO MOTION	SIII	I arrow (I)	La Ar Sanga Ar		Control Hotel American	Financial	(USANSE) M.S. Same (USAN) M. Sassan Tanksas (USANSE)		LOCADON E PROSTE MILETANIO ANTONIA MILETANIO ANTO MILETANIO EDIOCE STAGONIO	Special Control	SULY- COMPANY LOCATO	- C		Rank
Fancyburg Park	23	The state of the s	5	10	,	1.5		1.5		1	3 2	4	2 3	6	24	
Kingsdale	7.5	Integrated with mixed use development	4	8	5	5 7.5	5	7.5	4		5		5	10	43	3
MSC		Integrated with city adminstration, terminates view 4 from Southbound Kenny Rd.	5	10			5	7.5	5	,	4 3		5 4	8	38.5	5
Northam Park	23	.3	5	10		1.5	. 3	4.5	6	1	5 5	1	5	10	36	8
Northwest Kiwanis Park/ Burbank Park	27.6		5	10	3	1 1.5	1	1.5	7	7	2 2	4 7	1	2	19	a
Reed Road Park	N N	Site access and parking is through school property; ballfields are part of school programming; ac. includes fire	3	6		1 1.5	5 3	4.5	5		2	3	3 4	В	25	5
Sunny95 Park		Limited access, deep within neighborhood.	5	10	,	1.5	1	1,5	4	, ;	3 2		2	2	20	0
Thompson Park	49.4	A	5	10	1 14	1.5	1	1,5	2		2 2	7	. 2	4	21	1
			City owned (5), control via a partner (5), or no control requiring, acquisition (1); developer partner opportunity (3).	r c	Development would not reduce existing parkland (5), or development would reduce existing parkland (1)		Location can be part of a TIF, partnership, or other creative funding mechanism (5); no creative funding mechanism available related to site location (1);		Location is accessible via walking, bike, public transportation immediately adjacent, and cars (5): less than all modes above and/ or limitations to access (range 1-4)		Location is conducive to being accessible for both seniors and students (5); location may be more limited to access by either or both groups (range 1-4)		Rate central location (range 1-5)			

Ohio State University adjacent property: OSU ownership and not available.
 Griggs Reservoir Park: city of Columbus ownership and not available.

^{3.} Tremont Center: private ownership, not curently available, well-tenanted with local businesses.

^{4.} Tree of Life: private ownership, not curently available; zoning not compatible.


^{5.} Smith Nature Park: Insufficient acreage, and significant natural features.

^{6.} Miller Park: Insufficient acreage, and significant natural features.

^{7.} Senior Center: Insufficient acreage without absorbing adjacent Board of Education owned property and existing recreation facilities.

												PRI	EFERRED	SITE EV	ALUATI	ON											
SITE NAME	SITE SIZE (Parcel Acres)	SITE SIZE (potential building area acres)	SITE ACQUISITION COST	Weight Factor (1.5) / Score	SITE/BUILDING DEVELOPMENT COST	Weight Factor (1.2) / Score	SITE IS CENTRALLY LOCATED	Weight Factor (1.2) / Score	INFRASTRUCTURE/ STORMWATER CONSIDERATIONS	Weight Factor (1) / Score	ENVIRONMENTAL CONSIDERATIONS	Weight Factor (1) / Score	ACCESIBILITY - VEHICULAR	Weight Factor (1) / Score	ACCESIBILITY - WALKABLE	Weight Factor (1.2) / Score	PARKING CONSIDERATIONS	Weight Factor (1.1) / Score	ZONING / NEIGHBORHOOD COMPATABILITY	Weight Factor (1.2) / Score	ABILITY TO EXPAND AND GROW	Weight Factor (1) / Score	PARTNERSHIP OPPORTUNITIES	Weight Factor (1) / Score	ACHIEVES OTHER COMMUNITY GOALS/ECONOMIC GOALS	Weight Factor (1.1) / Score	Total Score
Kingsdale	6.2	6.2	3	4.5	3	3.6	5	6	3	3	5	5	5	5	5	6	5	5.5	5	6	2	2	3	3	3	3.3	52.9
MSC	7.4	7.4	5	7.5	4	4.8	4	4.8	3	3	3	3	4	4	4	4.8	4	4.4	4	4.8	3	3	3	3	3	3.3	50.4

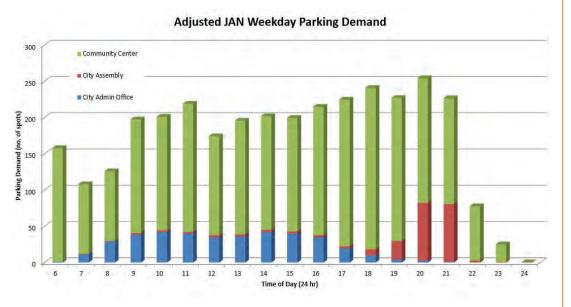
								- 10 0 5 11	AUDIT, TOTAL					
			The second secon	STEPHENT TO SEE	THE STATE OF	A STREET THEFT	MAINTERNATION	A 11 mp.1%	(A)	O PATICONATION	COMPRESSION CONTRACTOR	20 - 1 - 0 - 0 - 0 - 0 - 0 - 0 - 0 - 0 -	ASTRIBATED	00
Instructions	X acres	X acres	Low, medium, or high with notes describing acquisition.	Low, medium, or high with notes describing development considerations.	Indicate where the site is located and how 'central' the site is.	Describe the availability of existing infrastructure, cost to upgrade, and storm water impacts.	Note if there are any environmental concerns or benefits.	Describe how accessible the site in by vehicle, good access, signalized intersections, etc.	Describe how accessible the site is by walking and biking. Are there; good access, signalized intersections, etc.		Description of the zoning of the property and how it fits in the context of the neighborhood.	Indicate if the site has the opportunity to expand and grow over time for indoor and outdoor activities.	Does the site particularly lend itself to being developed under a partnership, or being available for provider/ operator/ wellness	Does the project achieve other community goals and economic benefits?
Kingsdale	5.2	6.2	Medium; ability to coordinate with developer partner	High: construction through development partner; shared elements with mixed uses (parking, access, utilities); ability to use TIF	Middle: central; access via city arterial streets	All available utilities; stormwater limited to urban techniques	No significant natural features; impervious site.	Highly accessible site from city arterial streets: Tremont Road and Northwes Blvd. Access to signalized intersections on bot streets shared with shopping center to the south.	neighborhoods, access	likely necessary to maintain urban	Zoning: PMUD Kingsdale - Town center with a mix of uses including office, retail, residential, and civic. Compatible with the vision of the PMUD as a civic use, integrated in and supportive of a mixed use district with strong connectivity to neighborhoods.	No - likely limited, if any future growth ability, unless vertical.	partnerships? Developer partnership opportunity; health partnerships may be limited due to proximity and current lease agreements.	Supports urban redevelopment of a vacant building in at urban core. Will help to support adjacent businesses
MSC	7.4	7.4	Low: currently owned by city	Medium: coordinate reuse of existing building or replace; potentially ability to use TIF	Middle: slightly central; access via city arterial streets	All available utilities; stormwater limited to urban techniques	Existing greenspaces with mature trees	Highly accessible site from city arterial streets: Tremont Road and Kenny Road. No signals.	Walk Score: 32 Existing sidewalks, few signalized intersections; continuous right at Tremont/ Kenny Transit Score: 35 COTA #1 adjacent on Kenny Road. Bike Score: 37 Bike tane existing on Tremont	be utilized, share with city uses if remaining; may	Zoning: RCD Residential Community Development District; residential uses in medium- to high- densily residential complexes. Also permits institutional, cultural, recreation uses. Permitted use. Generally compatible with densily intent of surrounding zoning districts, and proximity to other recreation uses. Site terminates a prominent roadway vista.	Limited growth potential, will be dependent on parking availability.	No current development partnership opportunities; no known restrictions on health partnerships.	Potential to utilize currently underutilized city- owned land; potential to share space with city services





Shared Parking Analysis – MSC Site

Shared parking based on layering of uses:



- Office and Assembly offset
- Potential reduction factor: 32%

Shared parking based on use-reduction variables:

Building / Space	Count	Units	Non- Captive	Lease Occupancy	Single Driver
City Admin Office	14,000	Square Feet	100%	100%	100%
City Assembly	398	Seats	95%	100%	90%
Community Center	98,000	Square Feet	100%	100%	80%

- Accounts for car pooling, visiting more than one use in single trip.
- Potential reduction factor: 18%

Upper Arlington Community Center Feasibility Study

Parking Analysis – MSC Site

Building L	Jse Area			Parking Required	
Communit	y Center:			Community Center (2.5/1000):	250 spaces
	1st Floor:	49,000	sq.ft.	(1/5 occupants)	
	2nd Floor:	49,000	sq.ft.	Office (3/1000):	42 spaces
	Total:	98,000	sq.ft.	Assembly: $(1/5 \text{ occupants})$:	80 spaces
				SubTotal:	372 spaces
Existing N	Nunicipal Service Ce	nter Uses			
(excludes	lobby and main circ	culation)		Shared Parking Reduction (18%)	-66 spaces
	City Admin. Office: 14,000 sq.ft. Assembly 5,519 sq.ft.			Dedicated Police Parking:	55 spaces
				Total Parking Required:	361 spaces
	Police	8,900	sq.ft.		
	specified 55 ded	icated sp	aces	Parking Provided (Existing MSC with addition):	
				Surface:	54 spaces
				Structured Parking (4 levels)	316 spaces
				Total	370 spaces
				Parking Provided (New Build):	
				Surface:	133 spaces
				Structured Parking (4 levels)	284 spaces
				Total	417 spaces

Parking Analysis – Kingsdale Site

Community Center Building:

Community Center: 98,000 sq.ft.

Office: 50,000 sq.ft.

Parking Required

Community Center (2.5/1000): 250 spaces

(1/5 occupants)

Office (5/1000): <u>250 spaces</u>


Total: 500 spaces

Shared Parking with developer-coordinated mixed-uses.















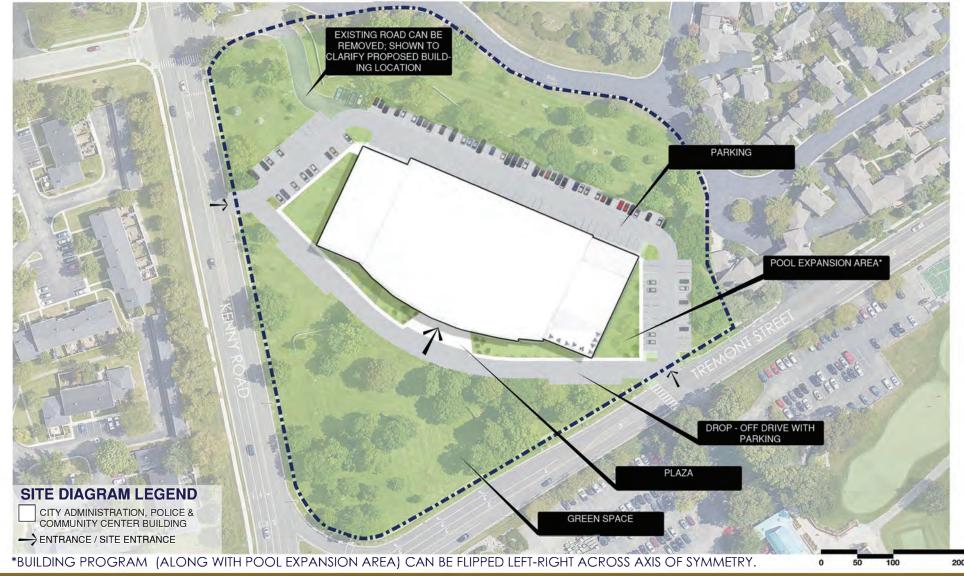
MSC SITE BUILDING OPTION STUDIES

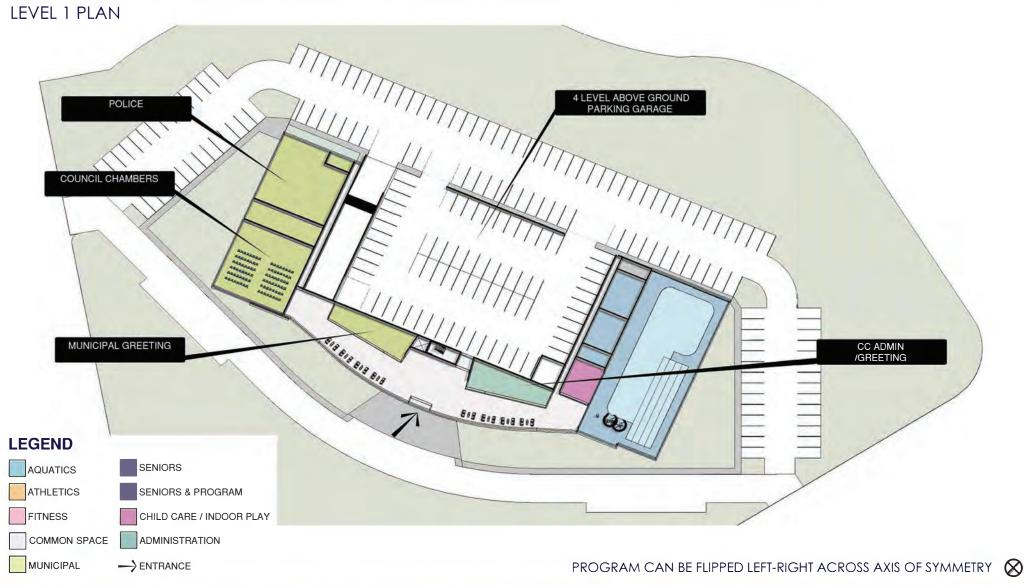
QUICK STUDIES

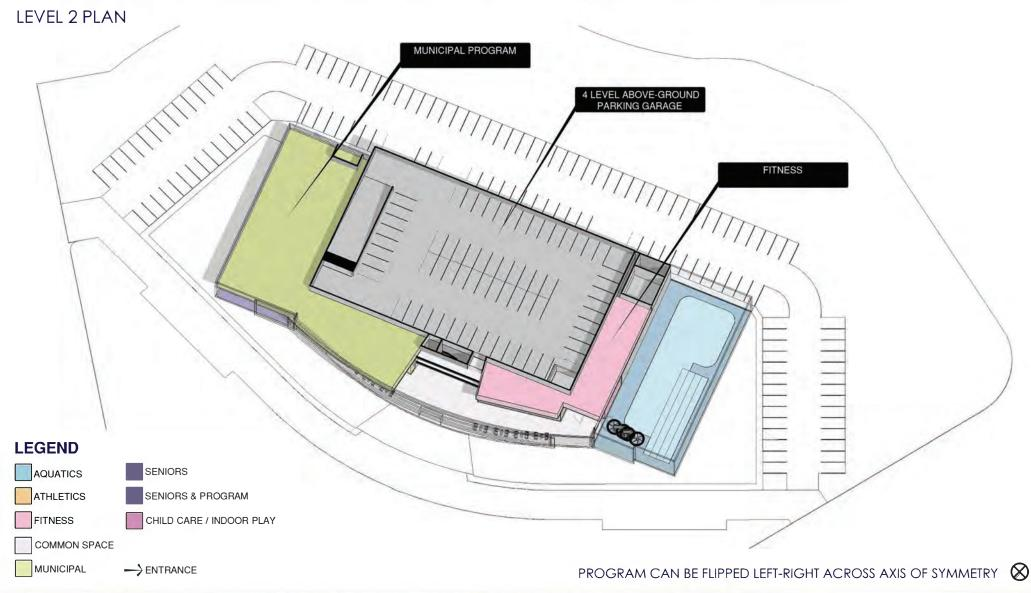


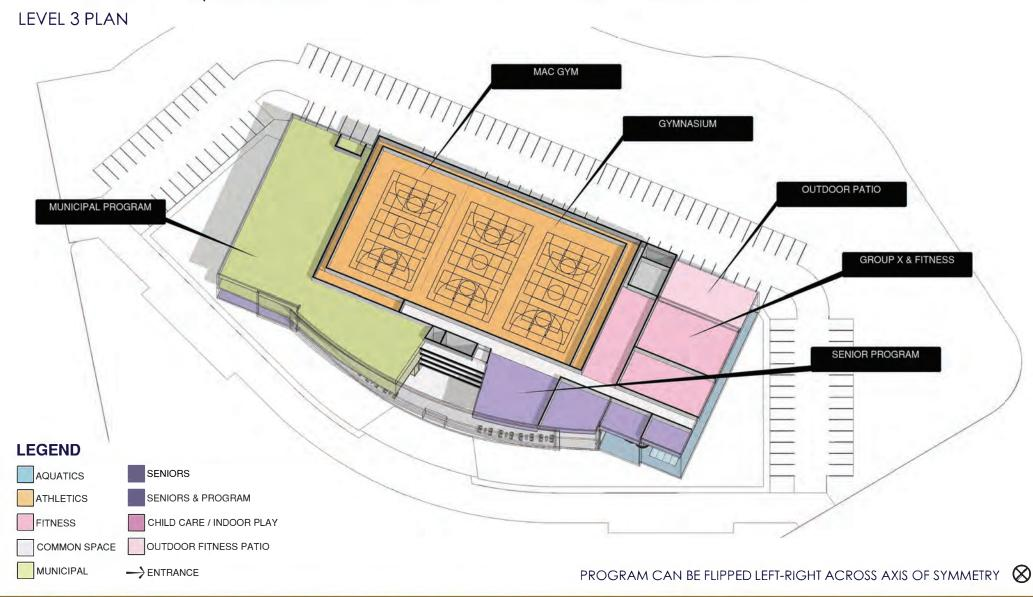


SITE PLAN












BUILDING MASSING & PROGRAM STACKING







KINGSDALE SHOPPING CENTER SITE
MIXED USE DEVELOPMENT











Townhouse & Apartment Building - View looking Northwest along Northwest Boulevard



Townhouse & Apartment Building - View looking Southwest from Northwest Boulevard



Senior Building - View looking Southeast along Tremont Road




Senior Building - View looking Northwest from within the site











Community Center Feasibility Study

KINGSDALE SHOPPING CENTER SITE
COMMUNITY CENTER
BUILDING MASSING, STACKING
& CIRCULATION









Upper Arlington Community Center Feasibility Study

KINGSDALE SITE DEVELOPMENT OPTION STUDIES





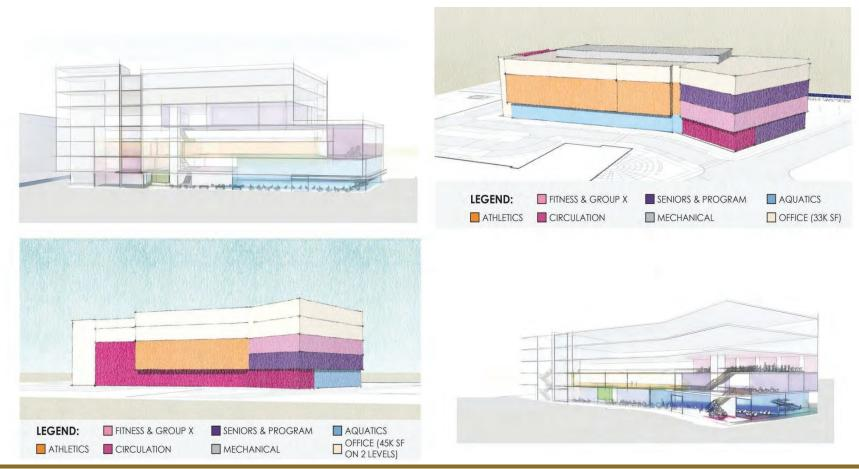




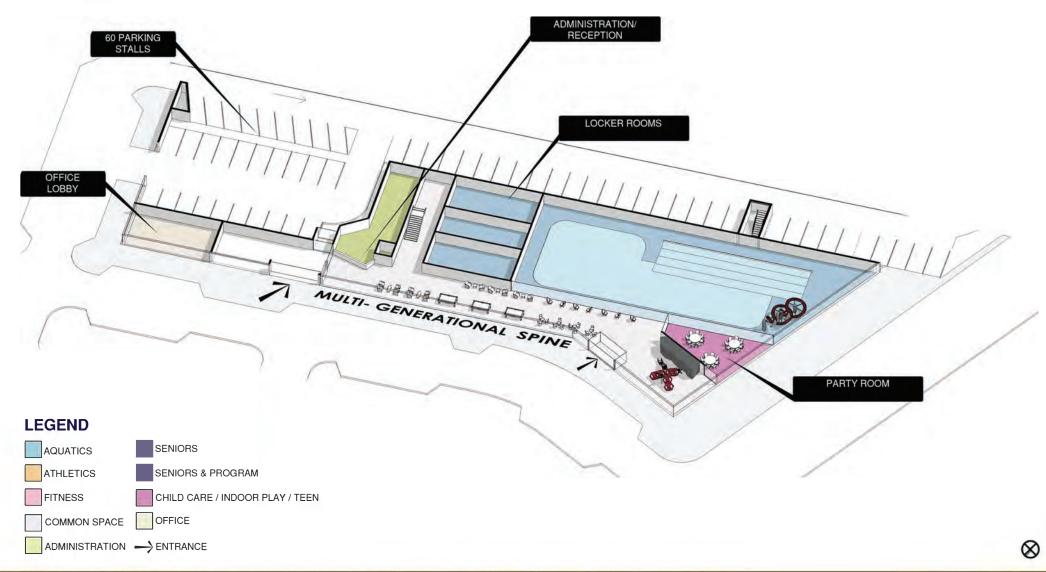
EDGE

KINGSDALE SITE BUILDING OPTIONS

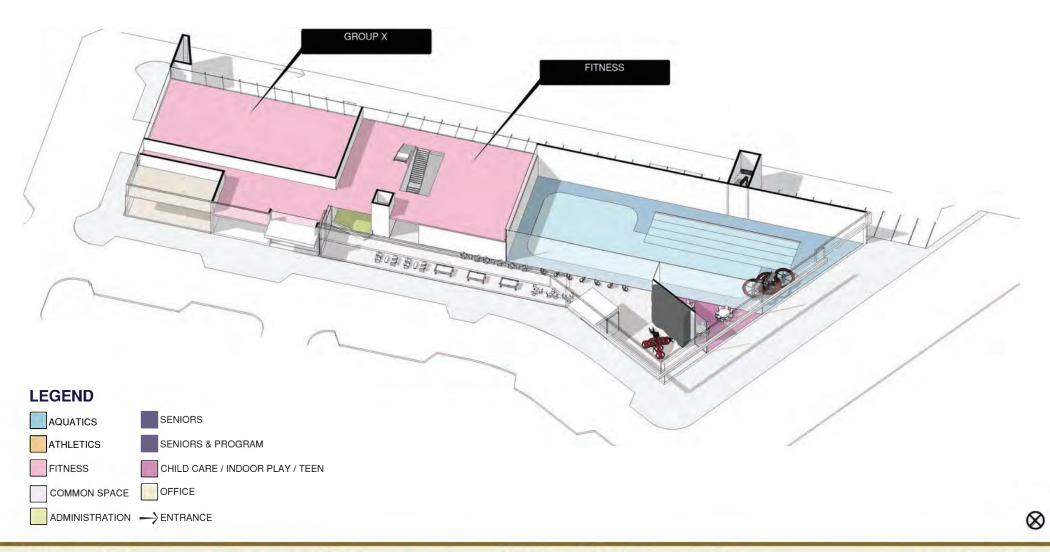
QUICK STUDIES



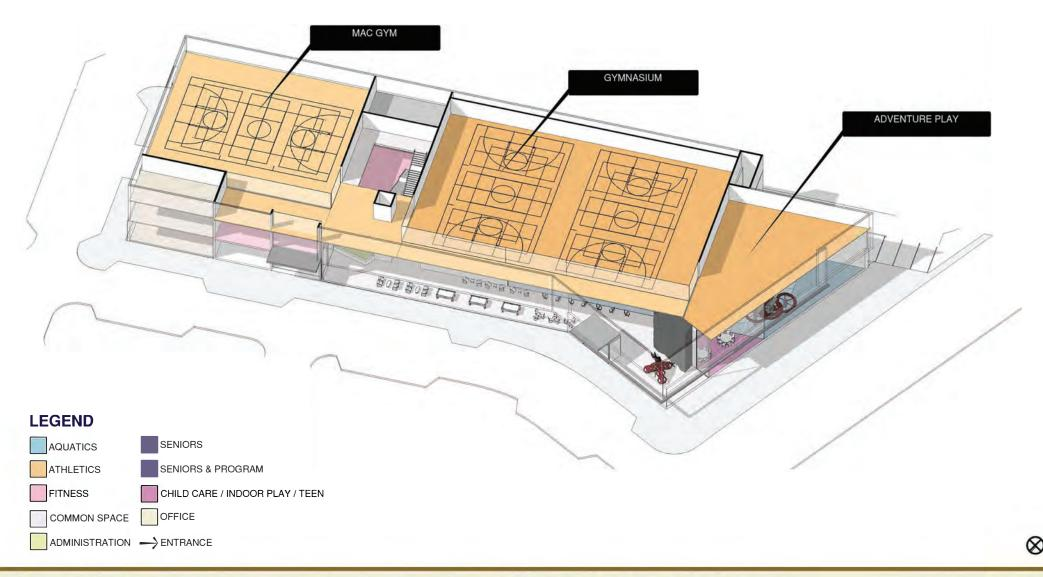
GROUND LEVEL PLAN / SITE PLAN



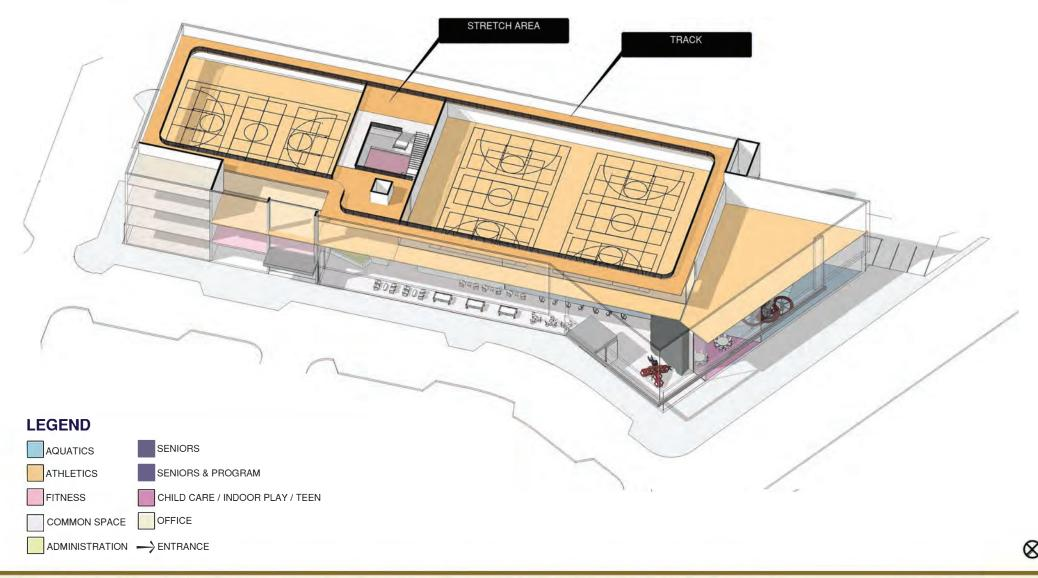
LEVEL 2 PLAN



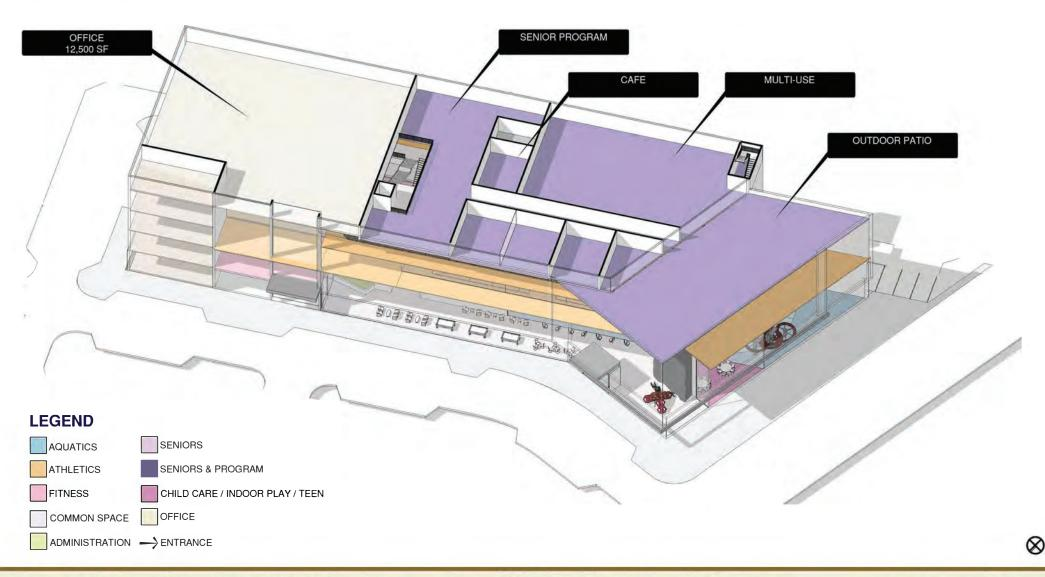
LEVEL 3 PLAN



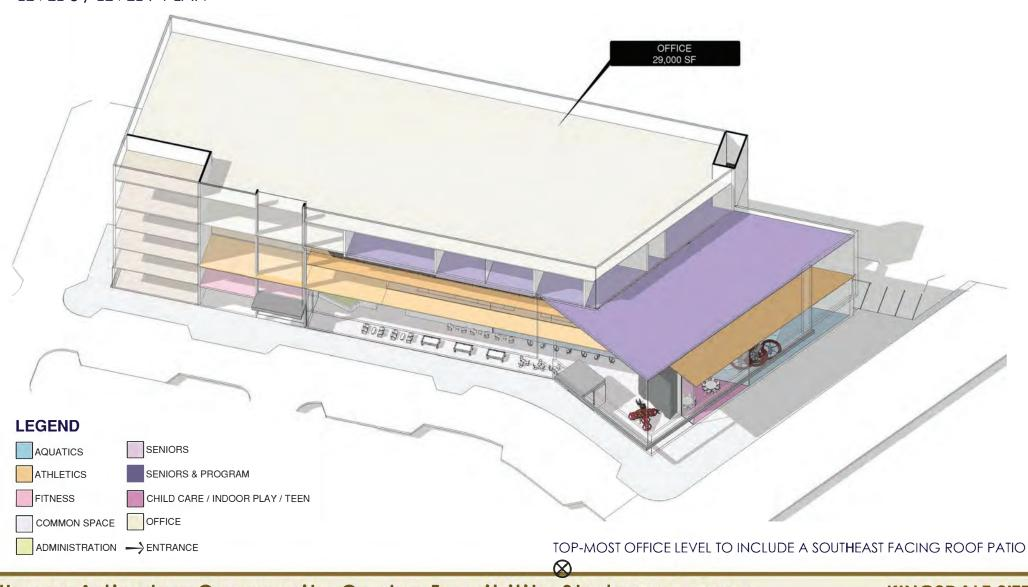
LEVEL 4 PLAN




LEVEL 5 PLAN




LEVEL 6 / LEVEL 7 PLAN



BUILDING MASSING & PROGRAM STACKING










Community Center Feasibility Study

NEXT STEPS











NEXT STEPS - PUBLIC INPUT

Oct. 7 Stakeholder Focus Groups Meetings

Oct. 8 Stakeholder Focus Group Meetings

Oct. 8 Community Meeting - 7:00 PM











Thank You

